#### CHAPTER 6 REFERENCES

# 6.1 **Summary**

No references are cited in this chapter.

# 6.2 Chapter 1, "Project Description"

- California Department of Cannabis Control. 2023. (May). Licensing of Commercial Cannabis Cultivation in Mendocino County Project Draft Environmental Impact Report. State Clearinghouse No. 2023080049.
- ——. 2024. (April) Cannabis Licensing Summary Report. Available: https://cannabis.ca.gov/resources/data-dashboard/. Accessed April 26, 2024.
- California Department of Finance. 2024. Report P-2B: Total Estimated and Projected Population for California Counties by Individual Year of Age. Available: https://dof.ca.gov/Forecasting/Demographics/projections/.
- County of San Diego. 2023. (October). *Draft Supplement to the 2011 General Plan Update Program Environmental Impact Report for the Climate Action Plan Update.* State Clearinghouse No. 2020120204.
- ——. 2024. County of San Diego Multiple Species Conservation Program South County Subarea Annual Report: Year 26.
- Cushman & Wakefield. 2024. *MarketBeat, San Diego County, Retail and Industrial Restate 1* Quarter 2024.
- DCC. See California Department of Cannabis Control.
- ERA Economics. 2017 (December). Economic Impact Analysis of CalCannabis Cultivation
  Licensing Program Regulations Standardized Regulatory Impact Assessment. Prepared
  for California Department of Food and Agriculture. Prepared for California Department
  of Food and Agriculture.
- SANDAG. See San Diego Association of Governments.
- San Diego Association of Governments. 2021. 2021 Regional Transportation Plan/Sustainable Communities Strategy.
- Santa Barbara County. 2017 (October). Cannabis Land Use Ordinance and Licensing Program Draft Environmental Impact Report. State Clearinghouse No. 2017071016. Prepared by Santa Barbara County and AMEC Foster Wheeler.
- Substance Abuse and Mental Health Services Administration. 2022 (December). 2021

  National Survey on Drug Use and Health. Available:

  https://www.samhsa.gov/data/release/2021-national-survey-drug-use-and-health-nsduh-releases. Accessed November 6, 2024.

- Trinity County. 2020. (November). *Trinity County Cannabis Program Final Environmental Impact Report*. State Clearinghouse No. 2018122049.
- Wilson, H., H. Bodwitch, J. Carah, K. M. Daane, C. M. Getz, T. E. Grantham, and V. Bustic. 2019. "First Known Survey of Cannabis Production Practices in California." *California Agriculture* 73(3). Available: http://dx.doi.org/10.3733/ca.2019a0015.
- Yolo County. 2019. (October). Yolo County Cannabis Land Use Ordinance Draft Environmental Impact Report. State Clearinghouse No. 2018082055.

# 6.3 Chapter 2, "Significant Environmental Effects of the Proposed Project"

No references are cited in this chapter.

## 6.4 Section 2.1, "Approach to the Environmental Analysis"

No references are cited in this section.

## 6.5 <u>Section 2.2, "Aesthetics"</u>

- County of San Diego. 1986. *Scenic Highway Element*. Adopted January 9, 1975. Available: https://www.sandiegocounty.gov/content/dam/sdc/pds/advance/oldgp/scenichighwayele ment.pdf. Accessed July 19, 2024.
- ——. 2009 (July). San Diego County General Plan Update Draft Environmental Impact Report. State Clearinghouse No. 2002111067. San Diego, CA.
- ———. 2011a (August). "Aesthetics." In *San Diego County General Plan Update Draft EIR.*Available:
  - https://www.sandiegocounty.gov/content/dam/sdc/pds/gpupdate/docs/BOS\_Aug2011/EIR/FEIR 2.01 Aesthetics 2011.pdf. Accessed July 19, 2024.
- ——. 2011b. County of San Diego General Plan. Available: https://www.sandiegocounty.gov/content/sdc/pds/generalplan.html. Accessed July 19, 2024.
- Yolo County. 2019 (October). Yolo County Cannabis Land Use Ordinance Draft Environmental Impact Report. Available: https://www.yolocounty.gov/home/showpublisheddocument/60781/637075240584370000. Accessed August 26, 2024.

## 6.6 <u>Section 2.3, "Agricultural Resources"</u>

- Al Heidary, M., J. P. Douzals, C. Sinfort, and A. Vallet. 2014 (July 6–10). "Influence of Nozzle Type, Nozzle Arrangement and Side Wind Speed on Spray Drift as Measured in a Wind Tunnel." *Proceedings of the International Conference of Agricultural Engineering*. Zurich, Switzerland.
- California Department of Conservation. 2020. San Diego County. Available: https://www.conservation.ca.gov/dlrp/fmmp/Pages/SanDiego.aspx. Accessed August 2024.

-. 2024. Important Farmland Categories. Available: https://www.conservation.ca.gov/dlrp/fmmp/Pages/Important-Farmland-Categories.aspx. Accessed August 2024. County of San Diego. 2009. (July). San Diego County General Plan Update Draft Environmental Impact Report. State Clearinghouse No. 2002111067. San Diego, CA. -. 2022. County of San Diego: 2022 Crop Statistics & Annual Report. Available: https://awmsdcropreport.com/PDF/AWM-2022-Crop-Statistics-and-Annual-Report.pdf. Accessed August 2024. DOC. See California Department of Conservation. Egan, J. F., E. Bohnenblust, S. Goslee, D. Mortensen, and J. Tooker. 2014. "Herbicide Drift Can Affect Plant and Arthropod Communities." Agriculture Ecosystems and Environment 185: 77–87. Available: https://doi.org/10.1016/j.agee.2013.12.017. National Agriculture Statistics Service. 2022. San Diego County 2022 Census of Agriculture. Available: https://ucanr.edu/sites/sdsmallfarms/files/398663.pdf. Accessed August 2024. Rasmussen, J. J., A. Baattrup-Pedersen, P. Wiberg-Larsen, U. S. McKnight, and B. Kronvang. 2011. "Buffer Strip Width and Agricultural Pesticide Contamination in Danish Lowland Streams: Implications for Stream and Riparian Management." Ecological Engineering 37(12): 1990–1997. Available: https://doi.org/10.1016/j.ecoleng.2011.08.016. Accessed August 2024. 6.7 Section 2.4, "Air Quality" BAAQMD. See Bay Area Air Quality Management District. Bay Area Air Quality Management District. 2022. CEQA Guidelines Chapter 4. Available: https://www.baagmd.gov/~/media/files/planning-and-research/cega/cega-guidelines-2022/cega-guidelines-chapter-4-screening finalpdf.pdf?rev=ac551d35a52d479dad475e7d4c57afa6&sc lang=en. Accessed August 27, 2024. Accessed August 27, 2024. California Air Resources Board. 2013. An Almanac of Emissions – 2013 Edition. Available: https://ww2.arb.ca.gov/our-work/programs/resource-center/technical-assistance/airquality-and-emissions-data/almanac. Accessed August 27, 2024. -. 2021. 2020 Mobile Source Strategy. Available: https://ww2.arb.ca.gov/sites/default/files/barcu/regact/2022/accii/fsor.pdf. Accessed August 27, 2024.

 2022. California Greenhouse Gas Emissions Inventory. Available: https://ww2.arb.ca.gov/ghg-inventory-data. Accessed May 8, 2023.

-. 2023. Public Hearing to Consider Advanced Clean Cars II Regulations. Available: https://ww2.arb.ca.gov/sites/default/files/barcu/regact/2022/accii/fsor.pdf. Accessed

August 27, 2024.

- ———. 2024. Ambient Air Quality Standards. Available: https://ww2.arb.ca.gov/sites/default/files/2024-08/AAQS%20Table\_ADA\_FINAL\_07222024.pdf. Accessed October 11, 2024.
- . n.d. Diesel Risk Reduction Plan. Available: https://ww2.arb.ca.gov/our-work/programs/diesel-risk-reduction-plan#:~:text=In%20September%202000%2C%20the%20California,and%2085%20perc ent%20by%202020.. Accessed August 27, 2024.
- CARB. See California Air Resources Board.
- City of Denver. 2018 (August 9). Cannabis Environmental Best Management Practices. Draft Section for Review: Air Quality. Department of Public Health & Environment.
- County of San Diego. 2011 (August). San Diego County General Plan Update Final Environmental Impact Report. State Clearinghouse No. 2002111067. City of San Diego, CA.
- Department of Planning and Land Use of San Diego County. 2007. *Guidelines for Determining Significance and Report Format and Content Requirements*. Available: https://www.sandiegocounty.gov/content/dam/sdc/pds/ProjectPlanning/docs/AQ-Guidelines.pdf. Accessed August 28, 2024.
- DPLU. See Department of Planning and Land Use of San Diego County.
- EPA. See US Environmental Protection Agency.
- First Canadian Odour Conference. 2018. *Odour Nuisance, Odour Assessment, Measurement and Control.* Calgary, AB, Canada.
- Kern County. 2017 (July). Kern County Cannabis Land Use Ordinance Project Draft Environmental Impact Report. State Clearinghouse No. 2017011058. Bakersfield, CA.
- National Highway Traffic Safety Administration. 2024. Final Rulemaking Federal Registers Section 49 Parts 523, 531, 533, 535, 546, and 537. Corporate Average Fuel Economy Standards for Passenger Cars and Light Trucks for Model Years 2027 and Beyond and Fuel Efficiency Standards for Heavy-Duty Pickup Trucks and Vans for Model Years 2030 and Beyond. Available: https://www.govinfo.gov/content/pkg/FR-2024-06-24/pdf/2024-12864.pdf. Accessed August 28, 2024.
- NHTSA. See National Highway Traffic Safety Administration.
- Nevada County. 2019 (January). *Draft Environmental Impact Report for the Nevada County Commercial Cannabis Cultivation Ordinance*. State Clearinghouse No. 2018082023. Nevada City, CA.
- Office of Environmental Health Hazard Assessment. 2012 (February). Request for Information on Chemicals Being Considered for Listing: Isopyrazam, Beta-Myrcene, Pulegone, and 3, 3', 4, 4' Tetrachloroazobenzene.
- Public Health Ontario. 2018 (April). Evidence Brief: Odours from Cannabis Production.

- San Diego Air Pollution Control District. 2022. *Comprehensive Monitoring Plan*. Available: https://www.sdapcd.org/content/dam/sdapcd/documents/monitoring/ComprehensiveMonitoringPlan.pdf. Accessed August 27, 2024.
- ——. 2023. 2022 Regional Air Quality Strategy. Available: https://www.sdapcd.org/content/dam/sdapcd/documents/grants/planning/Att.%20A%20-%202022%20RAQS.pdf. Accessed April 3, 2023.
- SDAPCD. See San Diego Air Pollution Control District.
- Trinity Consultants. 2019 (February). Assessment of Kind Farms Proposed Odor Control Methods. Oakdale, MN.
- US Environmental Protection Agency. 2024. Criteria Air Pollutants. Available: https://www.epa.gov/criteria-air-pollutants. Accessed August 27, 2024.
- Yolo County. 2019 (October). *Yolo County Cannabis Land Use Ordinance Draft EIR*. State Clearinghouse No. 2018082055. Woodland, CA.

## 6.8 <u>Section 2.5, "Biological Resources"</u>

- American Bird Conservancy. 2015. *Bird-Friendly Building Design*. Available: https://abcbirds.org/wp-content/uploads/2015/05/Bird-friendly-Building-Guide\_2015.pdf. Accessed July 21, 2024.
- Baumberger, K. L., M. V. Eitzel, M. E. Kirby, and M. H. Horn. 2019 (October 3). "Movement and Habitat Selection of the Western Spadefoot (*Spea hammondii*) in Southern California." *PLoS ONE* 14: e0222532.
- Bulger, J. B., N. J. Scott Jr., and R. B. Seymour. 2003. "Terrestrial Activity and Conservation of Adult California Red-Legged Frogs *Rana aurora draytonii* in Coastal Forests and Grasslands." *Biological Conservation* 110: 85–95.
- California Department of Fish and Wildlife. 2012 (March 7). Staff Report on Burrowing Owl Mitigation. Available: https://nrm.dfg.ca.gov/FileHandler.ashx?DocumentID=83843. Accessed July 21, 2024.
- ———. 2018 (March 20). Protocols for Surveying and Evaluating Impacts to Special Status Native Plant Populations and Sensitive Natural Communities. Available: https://nrm.dfg.ca.gov/FileHandler.ashx?DocumentID=18959&inliane. Accessed July 21, 2024.
- ———. 2023 (June). The Survey Considerations for California Endangered Species Act (CESA) Candidate Bumble Bee Species. Sacramento, CA. Available: https://nrm.dfg.ca.gov/FileHandler.ashx?DocumentID=213150&inline. Accessed July 21, 2024.
- ——. 2024. Terrestrial Connectivity Data and Resources. Available: https://wildlife.ca.gov/Data/BIOS. Accessed July 2024.

- California Department of Food and Agriculture. 2024. *Encycloweedia: Weed Ratings*. Available: https://www.cdfa.ca.gov/plant/IPC/encycloweedia/winfo\_weedratings.html#:~:text=lf%20a %20plant%20is%20found%20to%20probably%20be,rating%20of%20A%2C%20B%2C%20C%2C%20D%2C%20Q. Accessed July 21, 2024.
- California Native Plant Society. 2024a. *Inventory of Rare and Endangered Plants of California* (online edition, v9-5). Available: https://www.rareplants.cnps.org. Retrieved April 26, 2024.
- ——. 2024b. *A Manual of California Vegetation*. Available: https://vegetation.cnps.org/. Accessed July 2024.
- California Natural Diversity Database. 2024. Results of Electronic Records Search. California Department of Fish and Wildlife, Biogeographic Data Branch. Sacramento, CA. Retrieved April 26, 2024.
- California Wildlife Habitat Relationships. 2024a. Mountain Lion Life History Account. Available https://nrm.dfg.ca.gov/FileHandler.ashx?DocumentID=2607&inline=1. Accessed July 14, 2024.
- ———. 2024b. Stephen's Kangaroo Rat Range Map. Available: https://nrm.dfg.ca.gov/FileHandler.ashx?DocumentID=2486&inline=1. Accessed July 22, 2024.
- CDFA. See California Department of Food and Agriculture.
- CDFW. See California Department of Fish and Wildlife.
- CNDDB. See California Natural Diversity Database.
- CNPS. See California Native Plant Society.
- County of San Diego. 1998. *Multiple Species Conservation Plan Subarea Plan.* Available: https://www.sandiegocounty.gov/content/sdc/pds/mscp/sc/overview.html. Accessed December 21, 2023.
- ——. 2009. (July). San Diego County General Plan Update Draft Environmental Impact Report. State Clearinghouse No. 2002111067. City of San Diego, CA.
- ——. 2010a. San Diego County Biological Mitigation Ordinance. Available: https://www.sandiegocounty.gov/pds/mscp/docs/SCMSCP/BMO\_Update\_2010.pdf. Accessed December 21, 2023.
- ——. 2010b. County of San Diego Guidelines for Determining Significance and Report Format and Content Requirement: Biological Resources. Available: https://www.sandiegocounty.gov/content/dam/sdc/pds/ProjectPlanning/docs/Biological\_Guidelines.pdf. Accessed October 18, 2024.
- CWHR. See California Wildlife Habitat Relationships.

- Faber-Langendoen, D., J. Nichols, L. Master, K. Snow, A. Tomaino, R. Bitt.man, G. Hammerson, B. Heidel, L. Ramsay, A. Teucher, and B. Young. 2012. *NatureServe Conservation Status Assessments: Methodology for Assigning Ranks*. NatureServe. Arlington, VA.
- Fellers, G. M., and P. M. Kleeman. 2007. "California Red-Legged Frog (*Rana draytonii*) Movement and Habitat Use: Implications for Conservation." *Journal of Herpetology* 41 (2): 276–286.
- Sawyer, J. O., T. Keeler-Wolf, and J. Evens. 2009. *A Manual of California Vegetation*. California Native Plant Society Press. Sacramento, CA.
- Spencer, W. D., P. Beier, K. Penrod, K. Winters, C. Paulman, H. Rustigian-Romsos, J. Strittholt, M. Parisi, and A. Pettler. 2010 (February). *California Essential Habitat Connectivity Project: A Strategy for Conserving a Connected California. Prepared for California Department of Transportation, California Department of Fish and Game, and Federal Highway Administration*. Available: https://nrm.dfg.ca.gov/FileHandler.ashx?DocumentID=18366. Accessed July 21, 2024.
- State Water Resources Control Board. 2017a (October 17). Board Meeting Session (Division of Water Rights) Item 6: Consideration of a Proposed Resolution Adopting the Cannabis Cultivation Policy Principles and Guidelines for Cannabis Cultivation. Sacramento, CA.
- ———. 2017b (October). Response to 2017 Peer Review Comments on Draft Cannabis Cultivation Policy: Principles and Guidelines for Cannabis Cultivation. Sacramento, CA.
- ———. 2023. WQ Order 2023-0102-DWQ. Available: https://www.waterboards.ca.gov/board\_decisions/adopted\_orders/water\_quality/2023/wqo2023-0102-dwq.pdf. Accessed July 17, 2024.
- SWRCB. See State Water Resources Control Board.
- US Fish and Wildlife Service. 1999. *Survey Protocol for the Arroyo Toad*. Available: https://www.fws.gov/sites/default/files/documents/survey-protocol-for-arroyo-toad.pdf. Accessed July 12, 2024.
- ——. 2001. Least Bell's Vireo Survey Guidelines. Available: https://www.fws.gov/sites/default/files/documents/survey-protocol-for-least-bells-vireo.pdf. Accessed July 21, 2024.
- ——. 2004. Survey Guidelines for the Laguna Mountains Skipper. Available: https://www.fws.gov/sites/default/files/documents/survey-guidelines-for-laguna-mountains-skipper.pdf. Accessed July 22, 2024.
- ———. 2014. Quino Checkerspot Butterfly Survey Guidelines. Available: https://www.fws.gov/sites/default/files/documents/survey-guidelines-for-quino-checkerspot-butterfly.pdf. Accessed July 22, 2024.
- ——. 2024a. Information for Planning and Consultation electronic records search. Available: https://ecos.fws.gov/ipac/. Retrieved April 26, 2024.

- ——. 2024b. Hermes Copper Butterfly Survey Protocol. Available: https://www.fws.gov/sites/default/files/documents/hermes-copper-survey-protocol\_2024.pdf. Accessed July 22, 2024.
- USFWS. See US Fish and Wildlife Service.
- US Forest Service. 1993. Protocol for Surveying for Spotted Owls in Proposed Management Activity Areas and Habitat Conservation Areas. Originally published March 12, 1991. Available: https://www.fws.gov/media/protocol-surveying-proposed-management-activities-may-impact-northern-spotted-owls-0. Accessed July 21, 2024.
- Vickers, W., K. Zeller, H. Ernest, K. Gustafson, and W. Boyce. 2017. Mountain Lion (Puma concolor) Connectivity in the North San Diego County Multi-Species Conservation Plan Area, and Assessment of Mountain Lion Habitat Use and Connectivity in Northern San Diego and Southern Riverside and Orange Counties, with Special Focus on Prioritization of North San Diego County MSCP Lands for Conservation, and Identification of Critical Highway Barriers and Solutions. Prepared for San Diego County Association of Governments and California Department of Wildlife. San Diego, CA.
- Xerces Society of Invertebrate Conservation. 2018. State of the Monarch Butterfly Overwintering Sites in California. Report to the US Fish and Wildlife Services. Available: https://www.xerces.org/publications/scientific-reports/state-of-monarch-butterfly-overwintering-sites-in-california. Accessed July 17, 2024.

Xerces Society. See Xerces Society of Invertebrate Conservation.

# 6.9 Section 2.6, "Cultural and Paleontological Resources"

- County of San Diego. 2011a (August 3). San Diego County General Plan Conservation and Open Space Element. Available: https://www.sandiegocounty.gov/content/dam/sdc/pds/gpupdate/docs/GP/Conservation andOpenSpace.pdf. Accessed on July 20, 2024.
- ———. 2011b (August). San Diego County General Plan Update: Final Environmental Impact Report. Available: https://www.sandiegocounty.gov/content/dam/sdc/pds/gpupdate/docs/BOS\_Aug2011/EIR/FEIR\_0.00\_Title.TOC\_2011.pdf. Accessed on July 20, 2024.
- Native Talk. n.d. The Luiseño of California. Available: https://nativetalk.org/the-luiseno-of-california/. Accessed August 5, 2024.
- National Park Service. 2024. *Understand Cultural Landscapes*. Available: https://www.nps.gov/subjects/culturallandscapes/understand-cl.htm. Accessed August 5, 2024.
- NPS. See National Park Service.
- Office of Historic Preservation. 1995 (March). *Instructions for Recording Historical Resources*. Sacramento, CA.

- ——. 2024. Built Environment Directory (BERD). Available: https://ohp.parks.ca.gov/?page\_id=30338. Accessed August 5, 2024.
- OHP. See Office of Historic Preservation.
- SCIC. See South Coastal Information Center.
- Smith, B. F., and J. L. H. Conroy. 2022. *Phase I Cultural Resource Survey for APN 300-294-27*. Prepared for the City of San Diego.
- South Coastal Information Center. 2024 (May). Records Search of San Diego County. Project Identification: 20220011.01 San Diego Co Cannabis EIR. **CONFIDENTIAL DOCUMENT**
- University of San Diego. 2024. *Chronology of the Indigenous Peoples of San Diego County*. Available: https://www.sandiego.edu/native-american/chronology.php. Accessed October 22, 2024.
- USD. See University of San Diego.
- Viejas. See Viejas Band of Kumeyaay Indians.
- Viejas Band of Kumeyaay Indians. 2024. Kumeyaay History. Available: https://cdn.ca9.uscourts.gov/datastore/library/2014/09/15/White\_Kumeyaay.pdf. Accessed October 24, 2024.

## 6.10 <u>Section 2.7, "Energy"</u>

- California Air Resources Board. 2014 (February). *Proposed First Update to the Climate Change Scoping Plan*. Available: https://ww2.arb.ca.gov/sites/default/files/classic/cc/scopingplan/2013\_update/draft\_proposed\_first\_update.pdf. Accessed October 2024.
- ———. 2017 (November). California's 2017 Climate Change Scoping Plan: The Strategy for Achieving California's 2030 Greenhouse Gas Target. Available: https://www.arb.ca.gov/cc/scopingplan/scoping\_plan\_2017.pdf. Accessed October 2024.
- ——. 2022 (November 16). 2022 Scoping Plan for Achieving Carbon Neutrality. Available: https://ww2.arb.ca.gov/sites/default/files/2023-04/2022-sp.pdf. Accessed October 2024.
- California Department of Transportation. 2008 (May). 2007 California Motor Vehicle Stock, Travel and Fuel Forecast.
- California Energy Commission. 2021a. California Gasoline Data, Facts, and Statistics. Available: https://www.energy.ca.gov/data-reports/energy-almanac/transportation-energy/california-gasoline-data-facts-and-statistics. Accessed October 2024.
- ——. 2021b. California Energy Consumption Database. Available: https://www.ecdms.energy.ca.gov/. Accessed October 2024.

- 2022 (August). 2022 Building Energy Efficiency Standards. Publication Number: CEC-400-2022-010-CMF. Available: https://www.energy.ca.gov/sites/default/files/2022-12/CEC-400-2022-010\_CMF.pdf. Accessed October 2024.
- ——. 2023. 2023 Integrated Energy Policy Report. Commission Report. Available: https://www.energy.ca.gov/data-reports/reports/integrated-energy-policy-report-iepr/2023-integrated-energy-policy-report. Accessed October 2024.
- California Energy Commission and California Air Resources Board. 2003 (August). Reducing California's Petroleum Dependence. Available: https://www.arb.ca.gov/fuels/carefinery/ab2076final.pdf. Accessed October 2024.

Caltrans. See California Department of Transportation.

CARB. See California Air Resources Board.

CEC. See California Energy Commission.

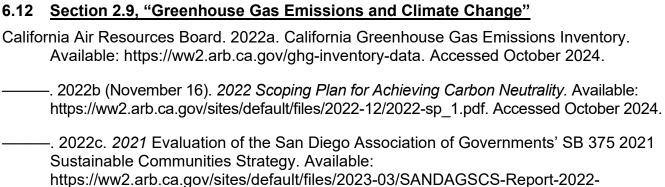
CEC and CARB. See California Energy Commission and California Air Resources Board.

- County of San Diego. 2011 (August). San Diego County General Plan Update Final Environmental Impact Report. State Clearinghouse No. 2002111067. City of San Diego, CA.
- ——. 2019. The Green Building Program. Available: https://www.sandiegocounty.gov/pds/greenbuildings.html. Accessed October 2024.
- EIA. See US Energy Information Administration.
- National Highway Transportation Safety Administration. 2023. *Corporate Average Fuel Economy*. Available: https://www.nhtsa.gov/laws-regulations/corporate-average-fuel-economy. Accessed October 2024.
- NHTSA. See National Highway Transportation Safety Administration.
- San Diego Community Power. 2023. Power Content Label for 2023. Available: https://sdcommunitypower.org/pcl/. Accessed January 8, 2025.
- San Diego Gas and Electric. 2023. Power Content Label for 2023. Available: https://www.sdge.com/sites/default/files/documents/16402%20SDGE\_PCL\_Sept23.01.pdf. Accessed January 8, 2025.
- SDCP. See San Diego Community Power.
- SDG&E. See San Diego Gas and Electric.
- US Energy Information Administration. 2022a, March 17. California State Profile and Energy Estimates. Available:

https://www.eia.gov/state/analysis.php?sid=CA#:~:text=California%20is%20the%20fourth-largest%20electricity%20producer%20in%20the,generation%20and%20about%20half%20 of%20California%27s%20utility-scale%20generation. Accessed October 2024.

6 References
——. 2022b. United States Transportation Energy Use. Available: https://www.eia.gov/energyexplained/use-of-energy/transportation.php. Accessed October 2024.
6.11 Section 2.8, "Geology, Soils, and Mineral Resources"
Bryant, W. A., and E. W. Hart. 2007. Fault Rupture Hazard Zones in California, Alquist-Priolo Earthquake Fault Zoning Act with Index to Earthquake Fault Zones Maps. Interim Revision. Special Publications 42. California Geological Survey.
California Institute of Technology. 2024. Earthquake Information Fault Name Index. Available: https://scedc.caltech.edu/earthquake/faults.html. Accessed July 17, 2024.
County of San Diego. 2009 (July). "Section 2.6: Geology and Soils." <i>General Plan Update Draft Environmental Impact Report</i> . Available: https://www.sandiegocounty.gov/content/dam/sdc/pds/gpupdate/docs/BOS_Aug2011/EIR/FEIR_2.06Geology_2011.pdf. Accessed July 8, 2024.
——. San Diego County. 2011. "Chapter 5: Conservation and Open Space Element." San Diego County General Plan. Available: https://www.sandiegocounty.gov/content/dam/sdc/pds/gpupdate/docs/GP/Conservation andOpenSpace.pdf. Accessed July 8, 2024.
——. San Diego County. 2021 (July). "Chapter 7: Safety Element." San Diego County General Plan. Available: https://www.sandiegocounty.gov/content/dam/sdc/pds/gpupdate/SafetyElement-Aug2021.pdf. Accessed July 8, 2024.
State Water Resources Control Board. 2023. WQ Order 2023-0102-DWQ. Available: https://www.waterboards.ca.gov/board_decisions/adopted_orders/water_quality/2023/wqo2023-0102-dwq.pdf. Accessed July 17, 2024.
SWRCB. See State Water Resources Control Board.
US Coological Survey 2024. The Medified Mercelli Scale of Earthquake Intensities. Available:

US Geological Survey. 2024. The Modified Mercalli Scale of Earthquake Intensities. Available: https://www.usgs.gov/programs/earthquake-hazards/modified-mercalli-intensity-scale. Accessed July 17, 2024.



ADA 1.pdf. Accessed October 2024.

- California Energy Commission. 2021. 2022 Nonresidential and Multifamily Compliance Manual: For the 2022 Building Energy Efficiency Standards. Available: https://www.energy.ca.gov/publications/2022/2022-nonresidential-and-multifamily-compliance-manual-2022-building-energy. Accessed October 2024.
- California Natural Resources Agency. 2018. Safeguarding California Plan: 2018 Update.
  Available:
  https://resources.ca.gov/CNRALegacyFiles/docs/climate/safeguarding/update2018/safeguarding-california-plan-2018-update.pdf. Accessed October 11, 2024.
- CARB. See California Air Resources Board.
- CEC. See California Energy Commission.
- County of San Diego. 2011 (August). San Diego County General Plan Update Final Environmental Impact Report. State Clearinghouse No. 2002111067. City of San Diego, CA.
- ——. 2024 (October). San Diego County CAP Update Draft Supplemental Environmental Impact Report. State Clearinghouse No. 2020120204. City of San Diego, CA.
- CNRA. See California Natural Resources Agency.
- DOT. See US Department of Transportation
- Eckerle, T., and T. Jones. 2020 (September). *Hydrogen Station Permitting Guidebook*. California Governor's Office of Business and Economic Development. Available: https://static.business.ca.gov/wp-content/uploads/2019/12/GO-Biz\_Hydrogen-Station-Permitting-Guidebook\_Sept-2020.pdf. Accessed October 2024.
- European Commission Joint Research Centre. 2018 (March 16). "Climate Change Promotes the Spread of Mosquito and Tick-Borne Viruses." *Science Daily*.
- Governor's Office of Planning and Research, California Energy Commission, and California Natural Resources Agency. 2018. *California's Fourth Climate Change Assessment*. Available: https://www.energy.ca.gov/sites/default/files/2019-11/Statewide\_Reports-SUM-CCCA4-2018-013\_Statewide\_Summary\_Report\_ADA.pdf. Accessed October 11, 2024.
- Intergovernmental Panel on Climate Change. 2013. Chapter 6, "Carbon and Other Biogeochemical Cycles." In *Climate Change 2013: The Physical Science Basis*, 465–570. Working Group I Contribution to the Fifth Assessment Report of the Intergovernmental Panel on Climate Change.
- ——. 2014. Climate Change 2014 Synthesis Report: Summary for Policymakers.
- IPCC. See Intergovernmental Panel on Climate Change.
- Lister, B. C., and A. Garcia. 2018. "Climate-Driven Declines in Arthropod Abundance Restructure a Rainforest Food Web." *PNAS* 115 (44): E10397–E10406.
- National Oceanic and Atmospheric Administration. 2019. *Annual 2019 Global Climate Report.*Available: https://www.ncei.noaa.gov/access/monitoring/monthly-report/global/201913.
  Accessed October 2024.

- NOAA. See National Oceanic and Atmospheric Administration.
- OPR et al. See Governor's Office of Planning and Research, California Energy Commission, and California Natural Resources Agency.
- United Nations. 2015. *Paris Agreement*. Available: https://unfccc.int/files/essential\_background/convention/application/pdf/english\_paris\_agreement.pdf. Accessed October 2024.
- US Department of Transportation. 2022. New Vehicle Fuel Economy Standards for Model Year 2024-2026. Available: https://www.transportation.gov/briefing-room/usdot-announces-new-vehicle-fuel-economy-standards-model-year-2024-2026. Accessed October 2024.
- Wade, Samuel. Branch chief. Transportation Fuels Branch, Industrial Strategies Division, California Air Resources Board, Sacramento, CA. June 30, 2017—email to Austin Kerr of Ascent regarding whether the Low Carbon Fuel Standard applies to fuels used by offroad construction equipment.
- Zarabi, Moe. Senior land use and environmental planner. Planning and Development Services, County of San Diego. December 18, 2024—email exchange between Darin Neufeld of Harris and Associates and Julia Wilson of Ascent regarding the feasibility of future cannabis operations meetings the Tier 2 requirements of the California Green Building Code.

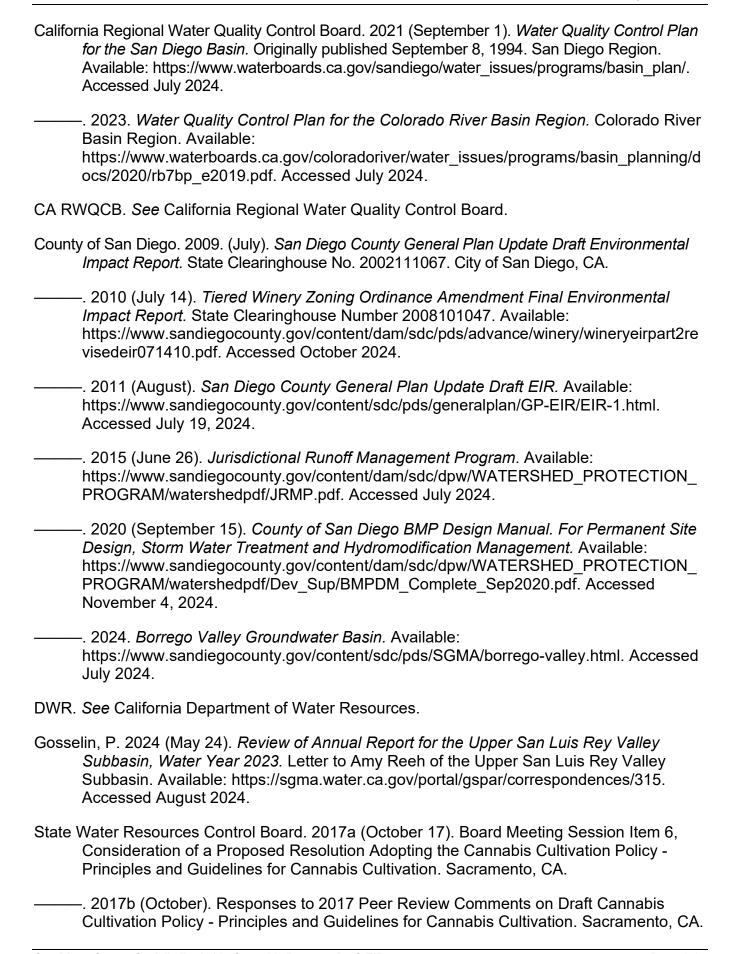
## 6.13 Section 2.10, "Hazards and Hazardous Materials"

- CalEPA. See California Environmental Protection Agency.
- California Department of Pesticide Regulation. 2015. Pesticide Use on Marijuana. Available: https://www.cdpr.ca.gov/docs/county/cacltrs/penfltrs/penf2015/2015atch/attach1501.pdf. Accessed July 2024.
- California Department of Toxic Substance Control. 2024. EnviroStor. Available: https://www.envirostor.dtsc.ca.gov/public/. Accessed July 11, 2024.
- California Environmental Protection Agency. 2024. Cortese List Data Resources. Available: https://calepa.ca.gov/sitecleanup/corteselist/. Accessed July 12, 2024.
- CalRecycle. 2024. SWIS Facility/Site Search. Available: https://www2.calrecycle.ca.gov/SolidWaste/Site/Search. Accessed July 12, 2024.
- CDPR. See California Department of Pesticide Regulation.
- County of San Diego. 2009. (July). San Diego County General Plan Update Draft Environmental Impact Report. State Clearinghouse No. 2002111067. City of San Diego, CA.
- ——. 2011 (August). San Diego County General Plan Update Environmental Impact Report. State Clearinghouse No. 2002111067. Sacramento, CA.
- ——. 2023. Multi-Jurisdictional Hazard Mitigation Plan. Available: https://www.sandiegocounty.gov/content/dam/sdc/oes/emergency\_management/HazMit/2023/MJHMP\_SD%20County%20Base%20Plan%202023.pdf. Accessed July 16, 2024.

- ——. 2024. Hazardous Incident Report Team. Available: https://www.sandiegocounty.gov/content/sdc/deh/hazmat/hmd\_hirt.html. Accessed July 18, 2024.
- DTSC. See California Department of Toxic Substance Control.
- Federal Motor Carrier Safety Administration. 2020 (February). National Hazardous Materials Route Registry By State: California. Available: https://www.fmcsa.dot.gov/sites/fmcsa.dot.gov/files/2020-02/California0220.pdf. Accessed July 2024.
- FMCSA. See Federal Motor Carrier Safety Administration.
- San Diego County Office of Education. 2024. Enrollment by District. Available: https://www.sdcoe.net/enrollment-by-district. Accessed August 2024.
- State Water Resources Control Board. 2024. Geotracker Database. Available: https://geotracker.waterboards.ca.gov/. Accessed July 11, 2024.
- SWRCB. See State Water Resources Control Board.

## 6.14 Section 2.11, "Hydrology and Water Quality"

- Borrego Spring Watermaster. 2023. *Exhibit "4" Baseline Pumping Allocations*. Available: https://borregospringswatermaster.com/wp-content/uploads/2023/11/Exhibit 4 BPA 20231001.pdf. Accessed July 2024.
- Borrego Valley Groundwater Sustainability Agency. 2019 (August). *Draft Final Groundwater Sustainability Plan for the Borrego Springs Groundwater Subbasin*. Available: https://www.sandiegocounty.gov/content/dam/sdc/pds/SGMA/GSP-Combined-Appendices-Opt-WithEBrackets.pdf. Accessed August 2024.
- California Department of Water Resources. 2020. *California's Groundwater Update 2020 (Bulletin 118)*. Available: https://data.cnra.ca.gov/dataset/calgw\_update2020. Accessed July 2024.
- San Pasqual Valley Basin Groundwater Sustainability Agency. 2023 (October 26). San Pasqual Valley Basin 2022 Groundwater Sustainability Plan. Available: https://sgma.water.ca.gov/portal/service/gspdocument/download/9955. Accessed July 2024.
- Pauma Valley Groundwater Sustainability Agency. 2024. San Luis Rey Valley Upper San Luis Rey Valley Subbasin 2022 Groundwater Sustainability Plan. Available: https://sgma.water.ca.gov/portal/service/gspdocument/download/10004. Accessed July 2024.
- ——. 2024a. GSP Annual Report 9-010 Upper San Luis Rey 2023 (Oct. 2022 Sep. 2023). Available: https://sgma.water.ca.gov/portal/gspar/preview/315. Accessed August 2024.
- ——. 2024b. GSP Annual Report 9-010 San Pasqual Valley 2023 (Oct. 2022 Sep. 2023). Available: https://sgma.water.ca.gov/portal/gspar/preview/314. Accessed August 2024.



- 2018. Winterization Protocols for Statewide Cannabis Order North Coast Region.
   Available:
   https://www.waterboards.ca.gov/northcoast/water\_issues/programs/cannabis/pdf/18110
   2/CANGO%20Winterization%20Monitoring%20and%20Reporting.pdf. Accessed
   January 4, 2024.

   State Water Resources Control Board. 2022. 2020-2022 California Integrated Report.
   Available:
   https://www.waterboards.ca.gov/water\_issues/programs/water\_quality\_assessment/202
   0\_2022\_integrated\_report.html. Accessed November 4, 2024.

   2023. General Order 2023-0102-DWQ. Available:
   https://www.waterboards.ca.gov/board\_decisions/adopted\_orders/water\_quality/2023/w
   qo2023-0102-dwq.pdf. Accessed July 2024.
- SWRCB. See State Water Resources Control Board.
- West Yost. 2024 (March). Water Year 2023 Annual Report for the Borrego Springs Subbasin. Prepared to Borrego Springs Watermaster. Available: https://borregospringswatermaster.com/wp-content/uploads/2024/03/R-940-Water-Year-2023-Annual-Report-FINAL.pdf. Accessed July 2024.
- Woodard & Curran. 2021 (September). San Pasqual Valley Groundwater Basin Groundwater Sustainability Plan. Available:
  https://www.sandiegocounty.gov/content/dam/sdc/pds/SGMA/SPV-Final-GSP-Vol-1-Plan-Final.pdf. Accessed July 2024
- Yolo County. 2019 (October). *Yolo County Cannabis Land Use Ordinance Draft EIR*. State Clearinghouse No. 2018082055. Prepared by Ascent.

# 6.15 Section 2.12, "Land Use and Planning"

County of San Diego. 2009. (July). San Diego County General Plan Update Draft Environmental Impact Report. State Clearinghouse No. 2002111067. City of San Diego, CA.

## 6.16 <u>Section 2.13, "Noise"</u>

- Ascent. 2023a (November). *Noise Technical Study for the 5037 Patata Street Industrial Development Project.* Prepared for the City of South Gate, South Gate, CA.
- ——. 2023b. Initial Study/Proposed Mitigated Negative Declaration (IS/MND) JFI III Application: Nunes Farm and Winery at Saralee's Vineyard Project. Prepared for JFIII.
- Berger, E. H., R. Neitzel, and C. A. Kladden. 2015 (June). *Noise Navigator Sound Level Database with Over 1700 Measurement Values*. University of Michigan, Department of Environmental Health Science. Ann Arbor. Available: https://multimedia.3m.com/mws/media/888553O/noise-navigator-sound-level-hearing-protection-database.pdf. Accessed July 16, 2024.

- California Department of Transportation. 2013 (September). *Technical Noise Supplement to the Traffic Noise Analysis Protocol*. California Department of Transportation Division of Environmental Analysis. Sacramento, CA. Prepared by ICF Jones & Stokes. Available: https://dot.ca.gov/-/media/dot-media/programs/environmental-analysis/documents/env/tens-sep2013-a11y.pdf. Accessed July 16, 2024.
- ——. 2020 (April). *Transportation and Construction Vibration Guidance Manual*. Available: https://dot.ca.gov/-/media/dot-media/programs/environmental-analysis/documents/env/tcvgm-apr2020-a11y.pdf. Accessed: July 2024.
- Caltrans. See California Department of Transportation.
- Carrier. 2022 (September). Product Data for GH5S Single-Stage Heat Pump Refrigerant. Catalog No. GH5S-01PD.
- County of San Diego. 2009 (January). County of San Diego Guidelines for Determining Significance: Noise. Available: https://www.sandiegocounty.gov/content/dam/sdc/dplu/docs/Noise-Guidelines.pdf. Accessed July 2024.
- ———. 2011 (August). San Diego County General Plan. Available: https://www.sandiegocounty.gov/content/dam/sdc/pds/gpupdate/docs/GP/NoiseElement.pdf. Accessed July 16, 2024.
- EDD. See Employment Development Department.
- Employment Development Department. 2024. San Diego County Profile. Available: https://labormarketinfo.edd.ca.gov/cgi/databrowsing/localAreaProfileQSResults.asp?me nuChoice=&selectedarea=San+Diego+County&selectedindex=37&geogArea=0604000 073&countyName=&employmentAll=on&employment=Unemployment+Rate&employment=Current+Employment+Statistics+%28CES%29&employment=Fast+Growing+Occup ations&employment=High+Wage+Occupations&SearchResult=3. Accessed August 2024.
- EPA. See US Environmental Protection Agency.
- Federal Highway Administration. 2006 (January). *Roadway Construction Noise Model User's Guide*. Washington, DC. Prepared by the Research and Innovative Technology Administration, Cambridge, MA.
- Federal Transit Administration. 2018. *Transit Noise and Vibration Impact Assessment.*Washington, DC. Available:
  https://www.transit.dot.gov/sites/fta.dot.gov/files/docs/research-

innovation/118131/transit-noise-and-vibration-impact-assessment-manual-fta-report-no-0123 0.pdf. Accessed July 16, 2024.

FHWA. See Federal Highway Administration.

FTA. See Federal Transit Administration.

SANDAG. See San Diego Association of Governments.

- San Diego Association of Governments. 2002 (April). (Not So) Brief Guide of Vehicular Traffic Generation Rates for the San Diego Region. Available: https://www.sandiegocounty.gov/content/dam/sdc/pds/ceqa/LehmanTPM/38%20Appen dix%20T9\_SANDAG%20Trip%20Generation%20Rates.pdf. Accessed August 2024.
- ———. 2021. San Diego Forward: The 2021 Regional Plan Final Environmental Impact Report. Available: https://www.sandag.org/-/media/SANDAG/Documents/PDF/regional-plan/2021-regional-plan/environmental-impact-report/eir-2021-regional-plan-chapters-1-9-2021-12-01.pdf. Accessed August 2024.
- ———. 2024. San Diego County Network. Available: https://gis.sandag.org/FreightViewer/#region/san%20diego/network. Accessed April 16, 2024.
- US Environmental Protection Agency. 1971 (December). *Noise from Construction Equipment and Operations, Building Equipment, and Home Appliances.* Washington, DC. Prepared by Bolt Baranek and Newman.

# 6.17 <u>Section 2.14, "Population and Housing"</u>

- California Department of Cannabis Control. 2024 (April). *Cannabis Licensing Summary Report.*Available: https://cannabis.ca.gov/resources/data-dashboard/. Accessed April 26, 2024.
- California Department of Finance. 2024 (May). E-5 Population and Housing Estimates for Cities, Counties, and the State, 2021-2024. Available: https://dof.ca.gov/forecasting/demographics/estimates/e-5-population-and-housing-estimates-for-cities-counties-and-the-state-2020-2024/. Accessed August 27, 2024.
- California Employment Development Department. 2024a. San Diego County Employment by Industry. Available: https://labormarketinfo.edd.ca.gov/data/employment-by-industry.html. Accessed August 21, 2024.
- ——. 2024b. California Employment by Industry. Available: https://labormarketinfo.edd.ca.gov/data/employment-by-industry.html. Accessed August 21, 2024.
- County of San Diego. 2009 (July). San Diego County General Plan Update Draft Environmental Impact Report. State Clearinghouse No. 2002111067. City of San Diego, CA.
- DCC. See California Department of Cannabis Control.
- DOF. See California Department of Finance.
- EDD. See California Employment Development Department.
- SANDAG. See San Diego Association of Governments.

- San Diego Association of Governments. 2021a. San Diego Forward: The 2021 Regional Plan, Appendix F: Regional Growth Forecast and Sustainable Communities Strategy Land Use Pattern. Available: https://www.sandag.org/-/media/SANDAG/Documents/PDF/regional-plan/2021-regional-plan/final-2021-regional-plan-appendix-f-2021-12-01.pdf. Accessed August 16, 2024.
- ———. 2021b. San Diego Forward: The 2021 Regional Plan Final Environmental Impact Report. Available: https://www.sandag.org/-/media/SANDAG/Documents/PDF/regional-plan/2021-regional-plan/environmental-impact-report/eir-2021-regional-plan-chapters-1-9-2021-12-01.pdf. Accessed August 16, 2024.

#### 6.18 Section 2.15, "Public Services"

CAL FIRE. See California Department of Forestry and Fire Protection.

- California Department of Forestry and Fire Protection. 2023 (June 15). San Diego County State Responsibility Area Fire Hazard Severity Zones. Available: https://34c031f8-c9fd-4018-8c5a-4159cdff6b0d-cdn-endpoint.azureedge.net/-/media/osfm-website/what-we-do/community-wildfire-preparedness-and-mitigation/fire-hazard-severity-zones/fire-hazard-severity-zones-map-2022/fire-hazard-severity-zones-maps-2022-files/fhsz\_county\_sra\_11x17\_2022\_sandiego\_2.pdf. Accessed July 15, 2024.
- ———. 2024. *Strategic Plan*. Available: https://www.paperturn-view.com/cal-fire-communications/cal-fire-strategicplan24-web?pid=ODg8828162&v=2&v=2. Accessed September 5, 2024.
- California Emergency Medical Services Authority. 2024. Program Responsibilities. Available: https://emsa.ca.gov/about\_emsa/. Accessed September 5, 2025.
- County of San Diego. 2009 (July). "Section 2.13 Public Services." *General Plan Update Draft Environmental Impact Report*. Available: https://www.sandiegocounty.gov/content/dam/sdc/pds/gpupdate/docs/BOS\_Aug2011/EIR/FEIR\_2.13\_-\_Public\_Services\_2011.pdf. Accessed July 12, 2024.
- ———. 2011. "Section 2.14 Recreation." General Plan Update Final Environmental Impact Report. Available: https://www.sandiegocounty.gov/content/dam/sdc/pds/gpupdate/docs/BOS\_Aug2011/EIR/FEIR 2.14 - Recreation 2011.pdf. Accessed July 18, 2024.
- ——. 2021 (July). "Chapter 7: Safety Element." General Plan. Available: https://www.sandiegocounty.gov/content/dam/sdc/pds/gpupdate/SafetyElement-Aug2021.pdf. Accessed July 8, 2024.

EMSA. See California Emergency Medical Services Authority.

#### 6.19 Section 2.16, "Transportation"

California Department of Transportation. 2024a (January). *California Manual on Uniform Traffic Control Devices*. Available: https://dot.ca.gov/-/media/dot-media/programs/safety-programs/documents/ca-mutcd/rev8/camutcd2014-rev8-all.pdf. Accessed July 18, 2024.

-. 2024b. *Encroachment Permits Manual*. Available: https://dot.ca.gov/programs/trafficoperations/ep/ep-manual. Accessed April 9, 2024. Caltrans. See California Department of Transportation. County of San Diego. 2005 (January). County Trails Program and the Community Trails Master Plan. Available: https://www.sandiegocounty.gov/content/sdc/pds/communitytrails-masterplan.html#:~:text=The%20County%20Trails%20Program%20involves.community%20tr ails%20and%20pathways%20plans. Accessed: April 9, 2024. -. 2009. (July). San Diego County General Plan Update Draft Environmental Impact Report. State Clearinghouse No. 2002111067. City of San Diego, CA. -. 2011 (August). San Diego County General Plan. Available: https://www.sandiegocounty.gov/content/dam/sdc/pds/docs/MobilityElement Oct2018.pdf. Accessed July 31, 2024. -. 2012 (March). *Public Road Standards*. Available: https://www.sandiegocounty.gov/content/dam/sdc/pds/ceqa/Soitec-Documents/Final-EIR-Files/references/rtcref/ch3.1.8/2014-12-19 CountyofSanDiego2012 PublicRoadStandards.pdf. Accessed April 2024. -. 2018 (October). County of San Diego Active Transportation Plan. Available: https://www.sandiegocounty.gov/content/dam/sdc/pds/advance/activetransportationplan /FinalATPOctober2018.pdf. Accessed April 11, 2024. -. 2018. Active Transportation Plan. Available: https://www.sandiegocounty.gov/content/sdc/pds/advance/ActiveTransportationPlan.html. Accessed April 9, 2024. -. 2022 (September). County of San Diego Transportation Study Guidelines. Available: https://www.sandiegocounty.gov/content/dam/sdc/pds/SB743/Transportation%20Study %20Guide%20-%20FINAL%20-%20September%202022.pdf. Accessed April 9, 2024. -. 2023a. County Maintained Road Register 2023. Available: https://www.sandiegocounty.gov/content/dam/sdc/dpw/COUNTY ROADS/roadspdf/roa dregister.pdf. Accessed April 9, 2024. -. 2023b (April). County of San Diego 2023 Consolidated Fire Code. Available: https://www.sandiegocounty.gov/content/dam/sdc/pds/docs/cosd-fire-code.pdf. Accessed April 2024. Metropolitan Transit System. 2023 (May). Adopted Fiscal Year 2024 Budget. San Diego, CA. Available: https://www.sdmts.com/sites/default/files/attachments/fy24-budget-bookfinal.pdf. Accessed April 11, 2024.

MTS. See Metropolitan Transit System.

NCTD. See North County Transit District.

- North County Transit District. 2022. *Breeze Fact Sheet*. Available: https://gonctd-bucket.s3.us-west-1.amazonaws.com/wp-content/uploads/2022/12/BREEZE-Fact-Sheet-December-2022.pdf. Accessed April 11, 2024.
- SANDAG. See San Diego Association of Governments.
- San Diego Association of Governments. 2021 (December). 2021 Regional Plan. Available: https://www.sandag.org/-/media/SANDAG/Documents/PDF/regional-plan/2021-regional-plan/final-2021-regional-plan-flipbook.pdf. Accessed April 9, 2024.
- 2022 (September). 2023 RTIP Regional Transportation Improvement Program FY 2023-2027. Available: https://www.sandag.org/-/media/SANDAG/Documents/PDF/funding/funding-and-programming/regional-transportation-improvement-program/final-2023-rtip-2022-11-30.pdf. Accessed April 9, 2024.

## 6.20 Section 2.17, "Tribal Cultural Resources"

- County of San Diego. 2009. (July). San Diego County General Plan Update Draft Environmental Impact Report. State Clearinghouse No. 2002111067. City of San Diego, CA.
- ———. 2011. "Section 2.5: Cultural and Paleontological Resources." General Plan Update Final Environmental Impact Report. Available: https://www.sandiegocounty.gov/content/dam/sdc/pds/gpupdate/docs/BOS\_Aug2011/EIR/FEIR\_2.05\_-\_Cultural\_2011.pdf. Accessed August 5, 2024.
- Kumeyaay. 2024. The Kumeyaay of Southern California. Available: https://www.kumeyaay.info/kumeyaay/. Accessed August 5, 2024.
- Native Talk. n.d. The Luiseño of California. Available: https://nativetalk.org/the-luiseno-of-california/. Accessed August 5, 2024.
- Smith, B. F., and J. L. H. Conroy. *Phase I Cultural Resource Survey for APN 300-294-27*. Prepared for the City of San Diego.
- Viejas. See Viejas Band of Kumeyaay Indians.
- Viejas. 2024. Kumeyaay History. Available: https://cdn.ca9.uscourts.gov/datastore/library/2014/09/15/White\_Kumeyaay.pdf. Accessed on October 24, 2024.

#### 6.21 Section 2.18, "Utilities and Service Systems"

California Public Utilities Commission. 2022. 2022 California Renewable Portfolio Standard. Available: https://www.cpuc.ca.gov/-/media/cpuc-website/industries-and-topics/documents/energy/rps/2022-rps-annual-report-to-the-legislature.pdf. Accessed June 5, 2024.

- City of San Diego. 2019. North City Water Reclamation Plant Expansion and North City Pure Water Facility. Available: https://www.sandiego.gov/sites/default/files/ncwrp ncpwf fact sheet - 11-13-19.pdf. Accessed August 22, 2024. -. n.d. Water and Wastewater Facilities. Public Utilities Department. Available: https://www.sandiego.gov/public-utilities/customer-service/water-wastewater-facilities. Accessed June 7, 2024. County of San Diego. 2009. (July). San Diego County General Plan Update Draft Environmental Impact Report. State Clearinghouse No. 2002111067. City of San Diego, CA. —. 2010 (April). General Plan Update Groundwater Study. Department of Planning and Land Use. Available: https://www.sandiegocounty.gov/content/dam/sdc/pds/gpupdate/docs/BOS Aug2011/EI R/Appn D GW.pdf. Accessed November 4, 2024. -. 2020. Sewer System Management Plan. Available: https://www.sandiegocounty.gov/content/dam/sdc/dpw/WASTEWATER/SDCSD Sewer System Management Plan 2020.pdf. Accessed July 24, 2024. -. 2022. Five-Year Review Report of the Countywide Integrated Waste Management Plan. Department of Public Works. San Diego, CA. Available: https://www.sandiegocounty.gov/content/dam/sdc/dpw/SOLID WASTE PLANNING an d RECYCLING/Files/2022%20Five-Year%20Review.pdf. Accessed June 5, 2024. -. 2023. Crop Statistics and Annual Report. Available: https://awmsdcropreport.com/PDF/AWM-2023-Crop-Statistics-and-Annual-Report.pdf Accessed: November 4, 2024. -. n.d.-a. San Diego County Sustainable Groundwork Management. Planning and Development Services. San Diego, CA. Available: https://www.sandiegocounty.gov/pds/SGMA.html. Accessed June 6, 2024. -. n.d.-b. Small Drinking Water Systems. Department of Environmental Health and Quality, San Diego, CA, Available: https://www.sandiegocounty.gov/content/sdc/deh/lwqd/lu sws.html. Accessed July 17, 2024. CPUC. See California Public Utilities Commission.
- Helix Water District. 2021. 2020 Urban Water Management Plan. Available: https://www.hwd.com/DocumentCenter/View/317/2020-Urban-Water-Management-Plan-PDF?bidId=. Accessed July 17, 2024.
- Lakeside Water District. 2021. 2020 Urban Water Management Plan. Available: https://lakesidewater.org/2020%20UWMP%20LWD.pdf. Accessed July 17, 2024.
- Metropolitan Water District of Southern California. 2021 (June). 2020 Urban Water Management Plan. Available: https://www.mwdh2o.com/media/21641/2020-urban-water-management-plan-june-2021.pdf. Accessed July 17, 2024.

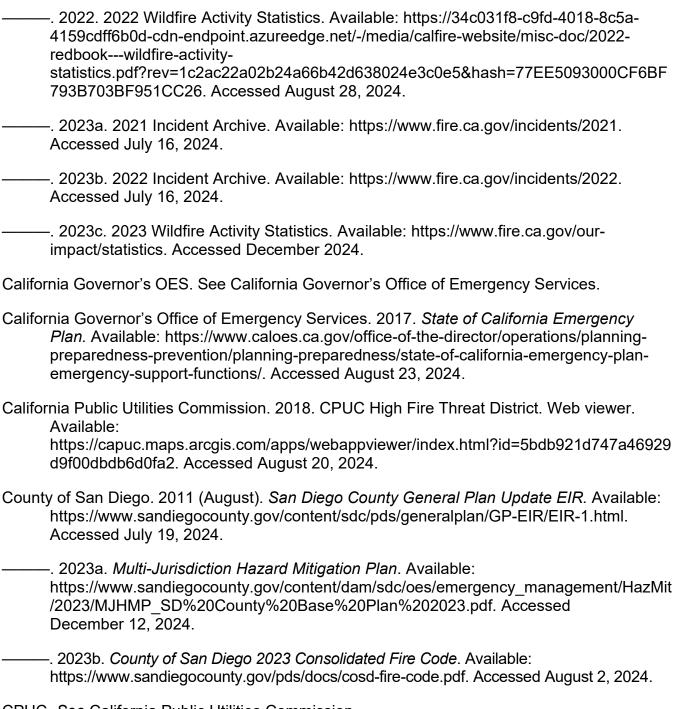
- Metro Wastewater Joint Powers Authority. n.d. About Us. Available: https://www.metrojpa.org/members. Accessed June 5, 2024.
- Metro Wastewater JPA. See Metro Wastewater Joint Powers Authority.
- Olivenhain Municipal Water District. 2021. 2020 Urban Water Management Plan. Available: https://www.olivenhain.com/wp-content/uploads/2020-UWMP\_FINAL-2.pdf. Accessed July 17, 2024.
- Otay Water District. 2021. 2020 Urban Water Management Plan. Available: https://lf.otaywater.gov/WebLink/DocView.aspx?id=926233&dbid=0&repo=OWD. Accessed July 17, 2024.
- Padre Dam Municipal Water District. 2021. 2020 Urban Water Management Plan. Available: https://www.padredam.org/DocumentCenter/View/5620/2020-Urban-Water-Management-Plan. Accessed July 17, 2024.
- Ramona Municipal Water District. 2021. 2020 Urban Water Management Plan. Available: https://www.rmwd.org/home/showpublisheddocument/3016. Accessed July 17, 2024.
- Rincon Del Diablo Municipal Water District. 2021. 2020 Urban Water Management Plan.
  Available:
  https://wuedata.water.ca.gov/getfile?filename=/public%2Fuwmp\_attachments%2F5272824943%2F2020%20UWMP.pdf. Accessed July 17, 2024.
- San Diego County LAFCO. See San Diego County Local Agency Formation Commission.
- San Diego County Local Agency Formation Commission. 2019 (August). *Municipal Service Review on the San Diego County Sanitation District*. Final Report August 2019. Government Code 56430. Available: https://www.sdlafco.org/home/showpublisheddocument/4450/637031870430970000. Accessed August 22, 2024.
- San Diego County Water Authority. 2014 (March). Final 2013 Regional Water Facilities
  Optimization and Master Plan Update. Prepared by CH2M Hill and Black & Veatch.
  Available: https://www.sdcwa.org/wpcontent/uploads/2020/12/04\_2013\_Master\_Plan\_Final.pdf. Accessed December 2, 2024.
- ———. 2021. 2020 Urban Water Management Plan. Available: https://www.sdcwa.org/wp-content/uploads/2021/08/2020-UWMP\_Final-Print-Version-July-2021-1.pdf. Accessed June 6, 2024.
- ——. n.d. Our Members. Available: https://www.sdcwa.org/member-agencies/our-members/. Accessed June 6, 2024.
- San Diego Gas and Electric. n.d.. Pipeline Safety & Reliability Project. Available: https://www.sdge.com/pipeline. Accessed June 5, 2024.
- Santa Fe Irrigation District. 2021. 2020 Urban Water Management Plan. Available: https://www.sweetwater.org/DocumentCenter/View/2594/2020-Urban-Water-Management-Plan-PDF. Accessed July 17, 2024.

- SDCWA. See San Diego County Water Authority.
- SDG&E. See San Diego Gas and Electric.
- Sweetwater Authority. 2021. 2020 Urban Water Management Plan. Available: https://www.sweetwater.org/DocumentCenter/View/2594/2020-Urban-Water-Management-Plan-PDF. Accessed July 17, 2024.
- Vallecitos Water District. 2021. 2020 Urban Water Management Plan. Available: https://www.vwd.org/departments/engineering/capital-facilities/urban-water-management-plan-uwmp-copy. Accessed July 17, 2024.
- Valley Center Municipal Water District. 2021. 2020 Urban Water Management Plan. Available: https://www.vcmwd.org/Portals/0/PDF/UWMP/UWMP.pdf. Accessed July 17, 2024.
- Vista Irrigation District. 2021. 2020 Urban Water Management Plan. Available: https://www.vidwater.org/files/beb86699a/VID+2020+UWMP.pdf. Accessed July 17, 2024.
- Yolo County. 2019. (October). Yolo County Cannabis Land Use Ordinance Draft Environmental Impact Report. State Clearinghouse No. 2018082055.

## 6.22 Section 2.19, "Wildfire"

- Abatzoglou, J. T., and A. P. Williams. 2016 (October 10). "Impact of Anthropogenic Climate Change on Wildfire across Western US Forests." *Proceedings of the National Academy of Sciences* 113(42): 11770–11775.
- Balch, J. K., B. A. Bradley, J. T. Abatzoglou, R. C. Nagy, E. J. Fusco, and A. L. Mahood. 2017 (March 14). "Human-Started Wildfires Expand the Fire Niche across the United States." *Proceedings of the National Academy of Sciences* 114(11): 2946–2951.
- CAL FIRE. See California Department of Forestry and Fire Protection.
- California Department of Forestry and Fire Protection. 2018. Characterizing the Fire Threat to Wildland-Urban Interface Areas in California. Available: https://frap.fire.ca.gov/projects/wui/525\_CA\_wui\_analysis.pdf. Accessed July 10, 2024.
  ——. 2019a. Strategic Plan 2019. Available: https://www.paperturn-view.com/cal-fire-communications/strategicplan2019-final?pid=MjU253660. Accessed July 10, 2024.
  ——. 2019b. 2019 Wildfire Activity Statistics. Available: https://www.fire.ca.gov/our-impact/statistics. Accessed December 2024.
  ——. 2020. 2020 Wildfire Activity Statistics. Available: https://www.fire.ca.gov/our-impact/statistics. Accessed December 2024.
  ——. 2021.2021 Wildfire Activity Statistics. Available: https://www.fire.ca.gov/our-impact/statistics.

impact/statistics. Accessed December 2024.



CPUC. See California Public Utilities Commission.

Dillis, C., V. Bustic, D. Moanga, P. Parker-Shames, A. Wartenberg, and T. E. Grantham. 2022. "The Threat of Wildfire is Unique to Cannabis Among Agricultural Sections in California." Exosphere 13(9): e4205. Available: https://esajournals.onlinelibrary.wiley.com/doi/10.1002/ecs2.4205. Accessed December 2024.

- Jason, Z. J., D. Shelp, J. Schumacher, and T. Hedglin. 2014. "Ignition Propensity of Cannabis (Marijuana) Cigarettes." 2014 International Symposium on Fire Investigation Science and Technology. Available: https://www.dropbox.com/s/s94w71qcvt72uiz/ISFI2014Proceedings\_IgnitionPropensityofCannabisCigarettes.pdf?dl=0. Accessed November 2024.
- Kim, Y., W. Covington, P. Ervin, R. Fitch, E. L. Kalies, D. Rideout, K. Rollins, et al. 2013 (May). The Efficacy of Hazardous Fuel Treatments: A Rapid Assessment of the Economic and Ecologic Consequences of Alternative Hazardous Fuel Treatments. Northern Arizona University. Flagstaff, AZ.
- Mann, M. L., E. Batllori, M. A. Moritz, E. K. Waller, P. Berce, A. L. Flint, L. E. Flint, and E. Dolfi. 2016 (April 28). "Incorporating Anthropogenic Influences into Fire Probability Models: Effects of Human Activity and Climate Change on Fire Activity in California." *PLoS One* 11(4): e0153589.
- Martinson, E. J., and P. N. Omi. 2013. *Fuel Treatments and Fire Severity: A Meta-Analysis*. Research Paper RMRS-RP-103WWW. US Forest Service, Rocky Mountain Research Station. Fort Collins, CO.
- Pagadala, M., M. A. Alam, T. M. R. Maxwell, and T. J. Curran. 2024 (January 1). "Measuring Flammability of Crops, Pastures, Fruit Trees, and Weeds: A Novel Tool to Fight Wildfires in Agricultural Landscapes." *Science of the Total Environment* 906. Available: https://www.sciencedirect.com/science/article/pii/S0048969723061168. Accessed November 2024.
- Radeloff, V. C., D. P. Helmers, H. Anu Kramer, M. H. Mockrin, P. M. Alexandre, A. Bar-Massada, V. Butsic, et al. 2018. "Rapid Growth of the US Wildland-Urban Interface Raises Wildfire Risk." *Proceedings of the National Academy of Sciences* 115(13): 3314–3319.
- Sacramento Metropolitan Air Quality Management District. 2019. Wildfire Smoke Information. Available: http://www.airquality.org/residents/public-outreach/wildfire-smoke-information. Accessed July 10, 2024.
- San Diego County Fire Authority. 2018 (August). Water Tank Standards for Fire Protection.
  Available:
  https://www.sandiegocounty.gov/content/dam/sdc/sdcfa/documents/prevention/CFA-600-WaterTankStandards.pdf. Accessed August 12, 2024.
- Schoennagel, T., J. K. Balch, H. Brenkert-Smith, and C. Whitlock. 2017 (April 17). "Adapt to More Wildfire in Western North American Forests as Climate Changes." *Proceedings of the National Academy of Sciences* 114(18): 4582–4590.
- Stewart, S. I., V. C. Radeloff, R. B. Hammer, and T. J. Hawbaker. 2007. "Defining the Wildland-Urban Interface." *Journal of Forestry*. Available: https://silvis.forest.wisc.edu/wp-content/uploads/sites/379/2018/10/Stewart-et-al-JOF-2007.pdf. Accessed August 26, 2024.
- Syphard, A. D., and J. E. Keeley. 2015. "Location, Timing, and Extent of Wildfire Vary by Cause of Ignition." *International Journal of Wildland Fire* 24(1): 37–47.

- Syphard, A. D., V. C. Radeloff, J. E. Keeley, T. J. Hawbaker, M. K. Clayton, S. I. Stewart, and R. B. Hammer. 2007. "Human Influence on California Fire Regimes." *Ecological Applications* 17(5): 1388–1402.
- Syphard, A. D., V. C. Radeloff, N. S. Keulen, R. S. Taylor, T. J. Hawbaker, S. I. Stewart, and M. K. Clayton. 2008. "Predicting Spatial Patterns of Fire on a Southern California Landscape." *International Journal of Wildland Fire* 17: 602–613.
- Tubbesing, C. L., D. L. Fry, G. B. Roller, B. M. Collins, V. A. Fedorova, S. L. Stephens, and J. J. Battles. 2019. "Strategically Placed Landscape Fuel Treatments Decrease Fire Severity and Promote Recovery in the Northern Sierra Nevada." Forest Ecology and Management 436: 45–55.
- Unified San Diego County Emergency Services Organization and County of San Diego. 2022 (September). *Operational Area Emergency Operations Plan*. Available: https://www.sandiegocounty.gov/content/sdc/oes/emergency\_management/oes\_jl\_oparea.html. Accessed August 12, 2024.

# 6.23 Chapter 3, "Environmental Effects Found Not to Be Significant"

No references are cited in this chapter.

## 6.24 Chapter 4, "Alternatives"

No references are cited in this chapter.

# 6.25 Chapter 5, "Other CEQA Sections"

- California Department of Cannabis Control. 2024a. *Harvest Report*. Available: https://cannabis.ca.gov/resources/data-dashboard/harvest-report/. Accessed August 2024.
- ———. 2024b. Data Dashboards. Available: https://cannabis.ca.gov/resources/data-dashboard/. Accessed August 2024.
- DCC. See California Department of Cannabis Control.

This page is intentionally left blank.