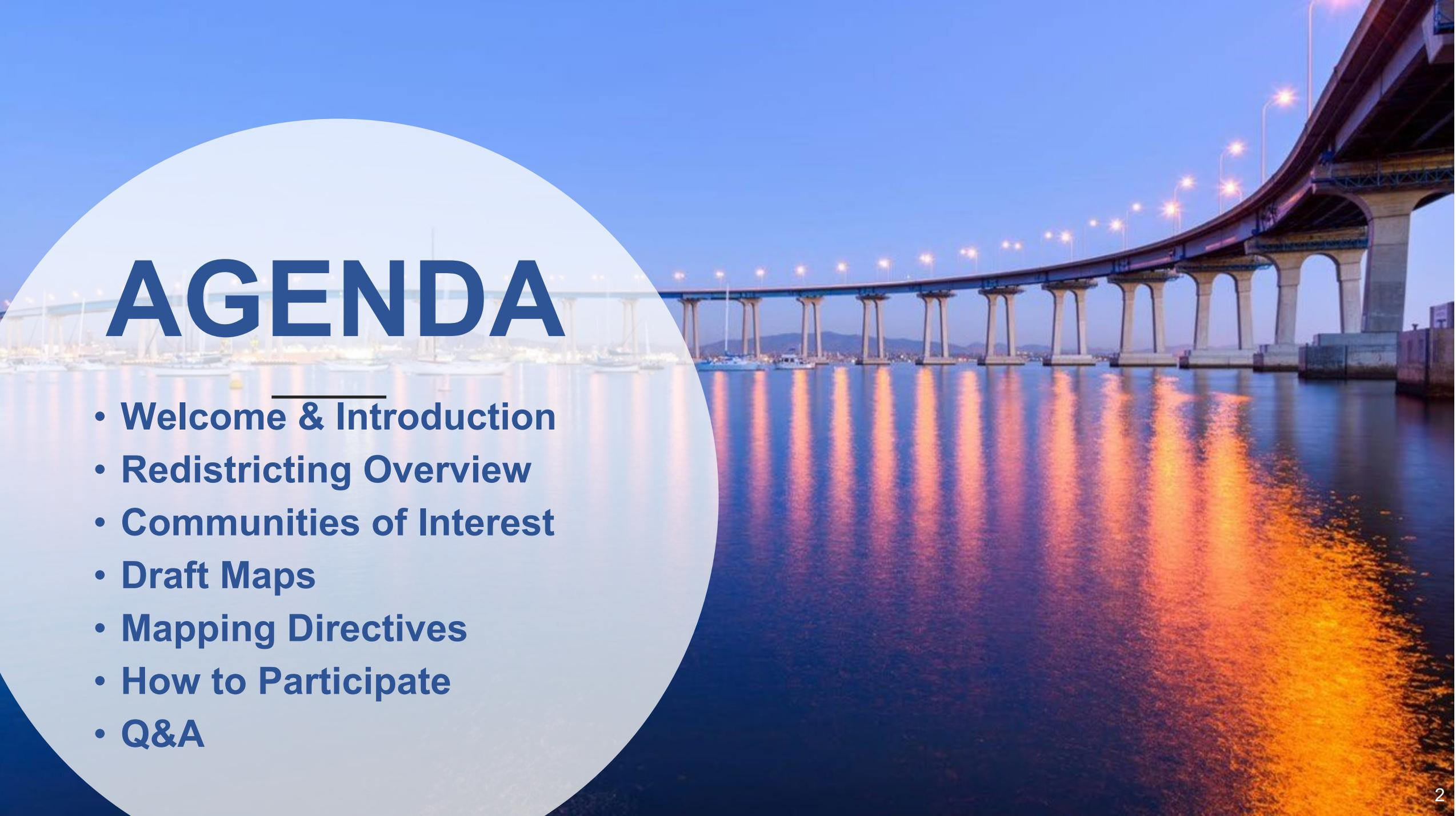




**COUNTY OF SAN DIEGO**  
**INDEPENDENT**  
**REDISTRICTING**  
**COMMISSION**





# AGENDA

- **Welcome & Introduction**
- **Redistricting Overview**
- **Communities of Interest**
- **Draft Maps**
- **Mapping Directives**
- **How to Participate**
- **Q&A**



# Redistricting in San Diego County

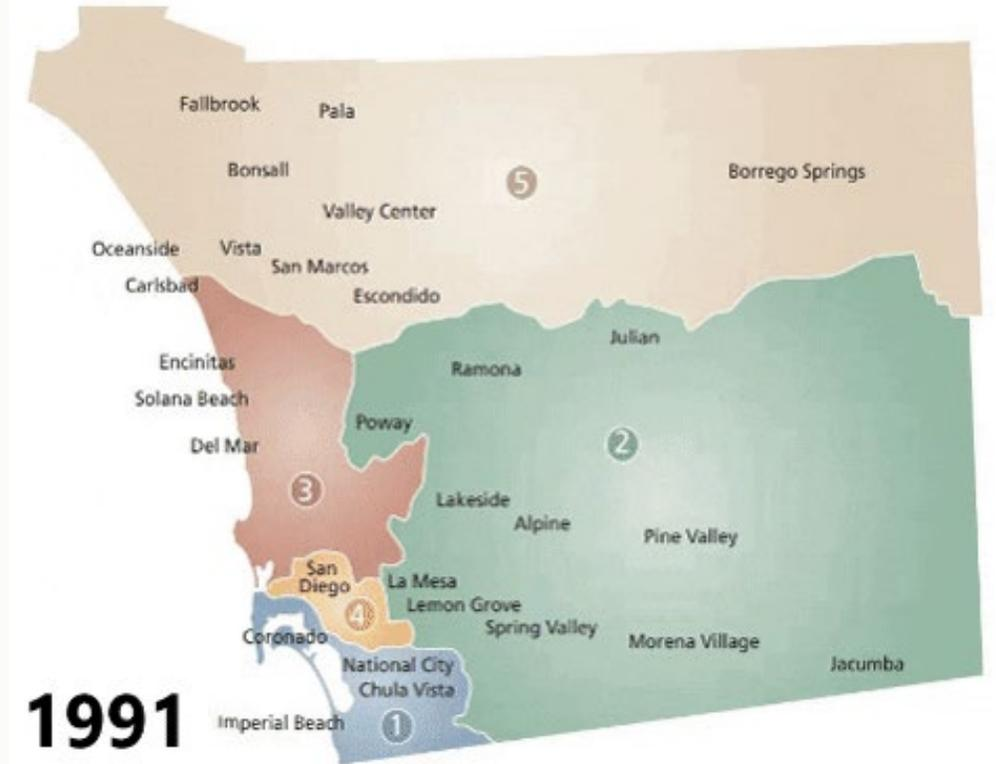
The process of **redrawing district boundaries** for each of the five supervisorial districts so that each district has **reasonably equal populations**.

# Criteria\* Used to Redraw District Boundaries

1. Have reasonably equal population
2. Comply with Voting Rights Act
3. Be contiguous
4. Minimize division of cities, neighborhoods, and communities of interest
5. Be geographically compact

## May NOT:

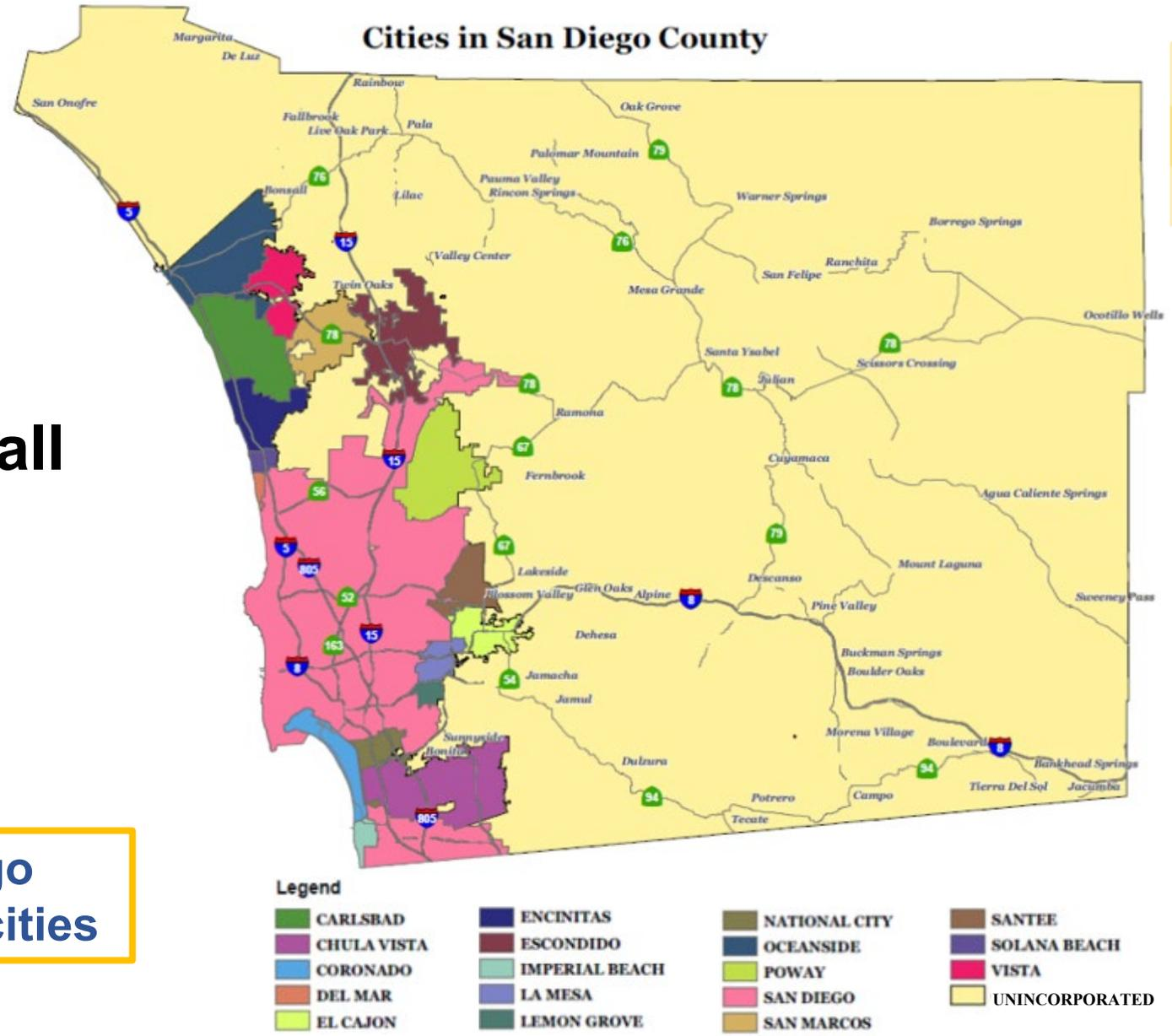
- Consider place of residence of any incumbent or political candidate
- Favor or discriminate against an incumbent, political candidate, or political party



# Criteria\* Specific to San Diego County

- At least three districts shall include unincorporated territory
- Two must be primarily unincorporated areas

The County of San Diego includes 18 incorporated cities



\*San Diego County Charter, Article IV, Section 400.1



# 2021-2022 ADOPTED FISCAL YEAR BUDGET

COUNTY OF SAN DIEGO



# \$7.23 BILLION

## Why does Redistricting Matter?

- Public Health (COVID-19 response)
- Social Services
- Election Services
- Voter Registration
- Roads
- Parks
- Water
- Libraries
- Law Enforcement/Jails



# How will the County of San Diego Redistricting Commission gather information to redraw boundaries?



**2020  
Census  
data**



**Public input to help  
us learn about and  
understand  
communities of  
interest**



# What are Communities of Interest (COI)?

- A contiguous population that shares common social or economic interests that should be included within a single district for purposes of effective and fair representation.
- COI do not include relationships with political parties, incumbents, or political candidates.

THE MOST IMPORTANT  
SOURCE OF  
INFORMATION IS FROM  
**YOU!**  
**THE PUBLIC**

**YOUR  
VOICE  
MATTERS**



# Ways to Provide Public Input on COI

**One person one vote – every person’s vote counts equally!**



- **Provide oral testimony at public hearings**
- Submit written testimony at any time - email, regular mail, submitting eComments via IRC website
- Draw your community - electronic tool at website or paper map
- Provide as much detail as you can about your community and the characteristics or issues that bind you together and why you should be united in a single district!

# Adjusted Census Data

2010

County Total Population	Ideal District Population	Overall Range	District	District Population	Percent Deviation	Number Over / Under Ideal District Population
3,095,313	619,063	2.7%	1	609,527	-1.5%	-9,536
			2	620,881	0.3%	1,818
			3	617,935	-0.2%	-1,128
			4	626,452	1.2%	7,389
			5	620,518	0.2%	1,455

2020

County Population Enumeration	Ideal District Population	Overall Range	District	Population Enumeration per District	Percent Deviation	Magnitude Over / Under Ideal District Population
3,302,262	660,452	5.0%	1	639,389	-3.2%	-21,063
			2	664,303	0.6%	3,851
			3	672,094	1.8%	11,642
			4	658,143	-0.3%	-2,309
			5	668,333	1.2%	7,881

# Adjusted Census Data

## 2010 to 2020 Total Population Change

County Population Change	Percent County Population Change	District	Population Change per District	Percent Population Change per District
<b>206,949</b>	<b>6.7%</b>	1	29,862	4.9%
		2	43,422	7.0%
		3	54,159	8.8%
		4	31,691	5.1%
		5	47,815	7.7%



# County of San Diego Redistricting Process

**Hold Public Meetings**

**Conduct Pre-mapping Public Hearings**

**Gather Public Testimony**

**Draw Draft Maps**

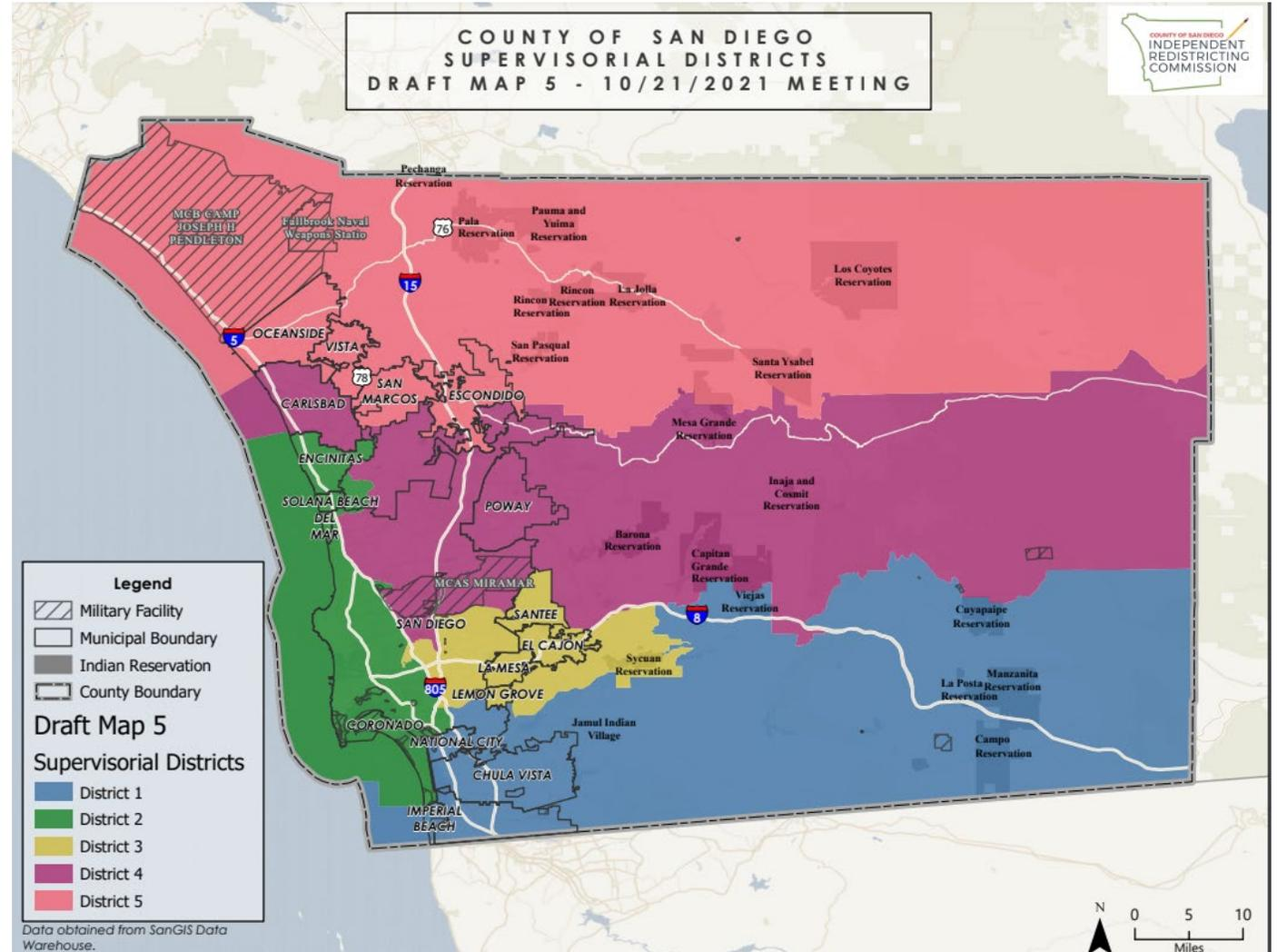


**Conduct Draft Map Public Hearings**

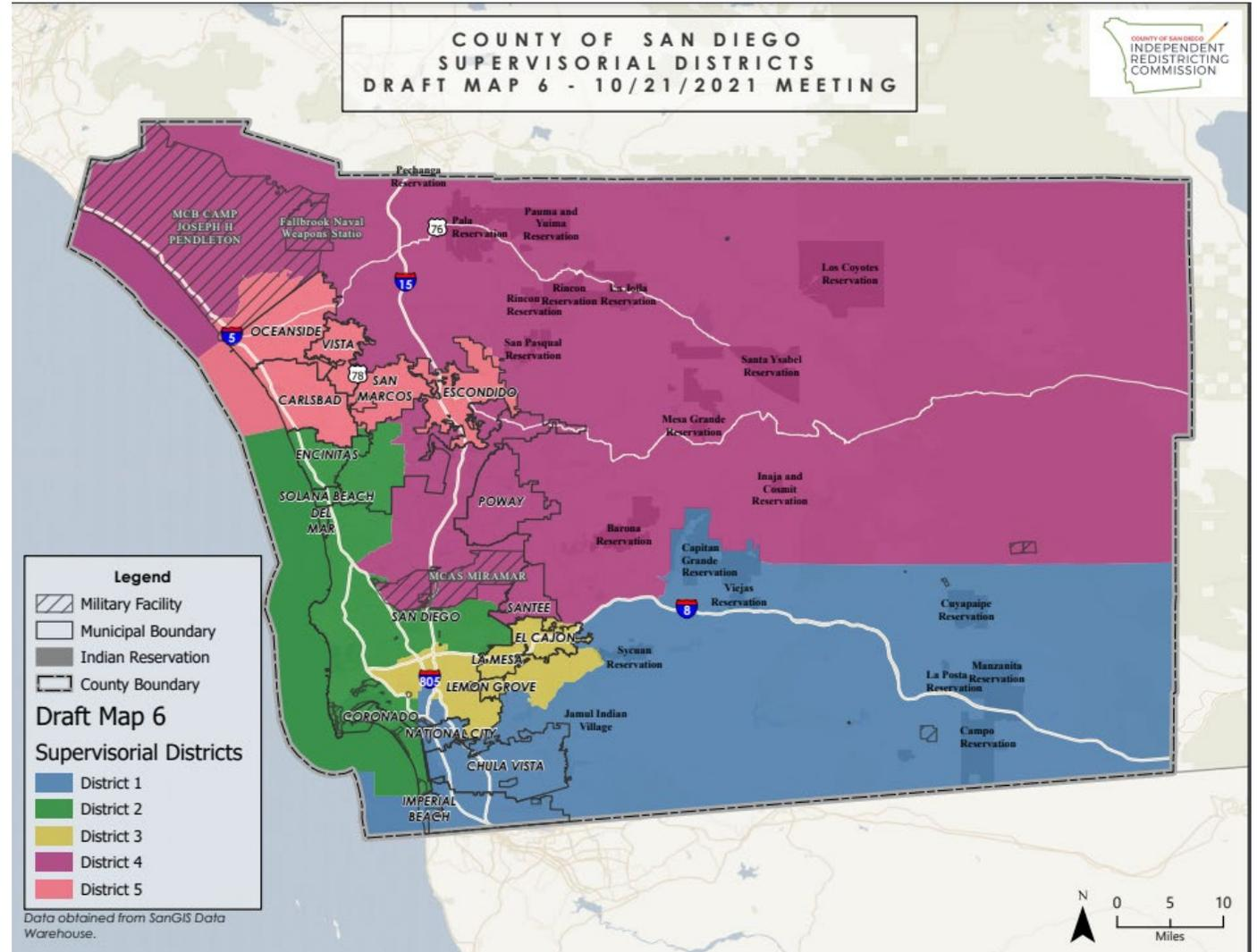
**Adopt Final Map**

Draft Maps Reviewed in IRC Draft Map  
Public Hearing on Nov 1

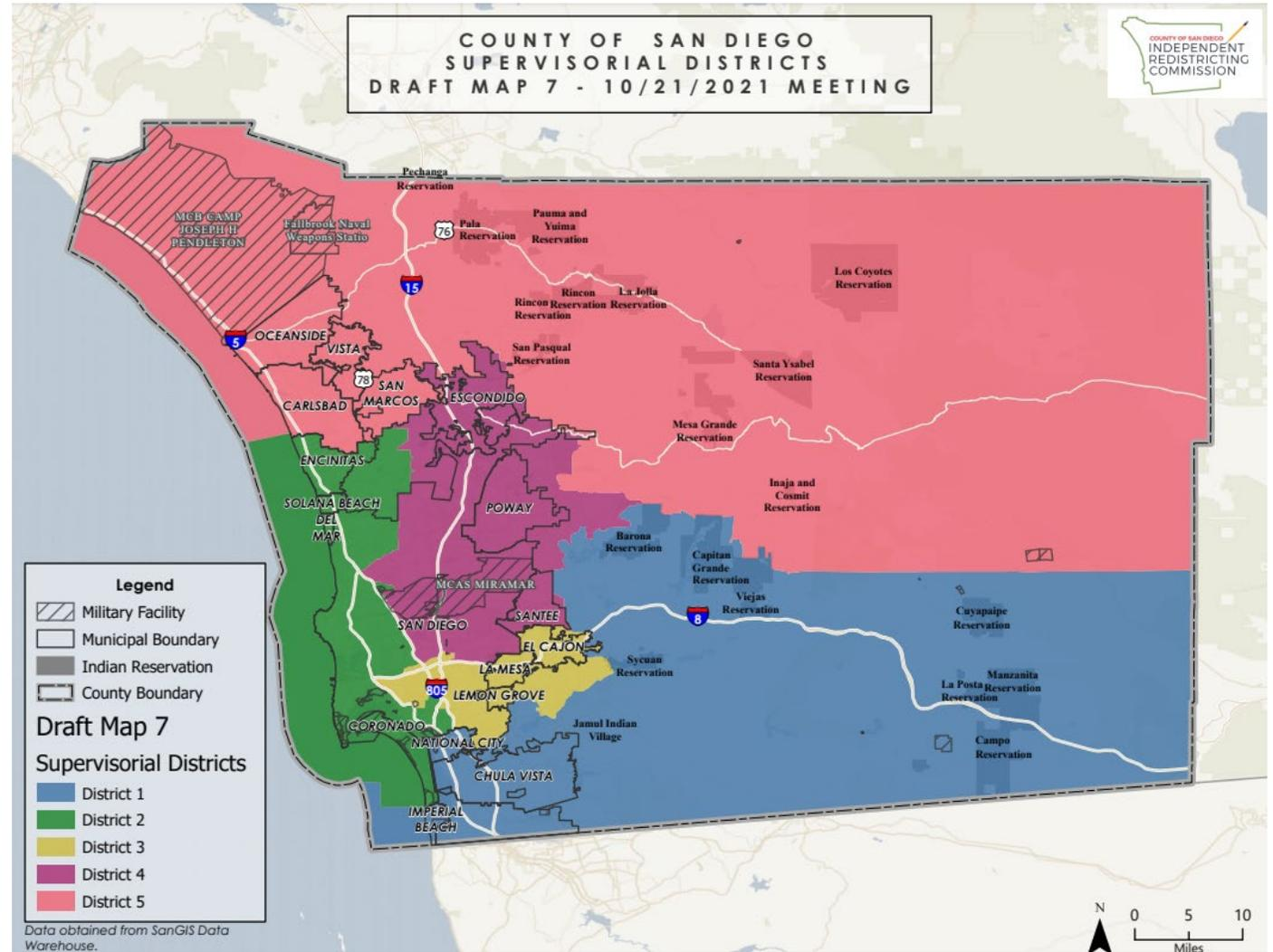
# Draft Map 5



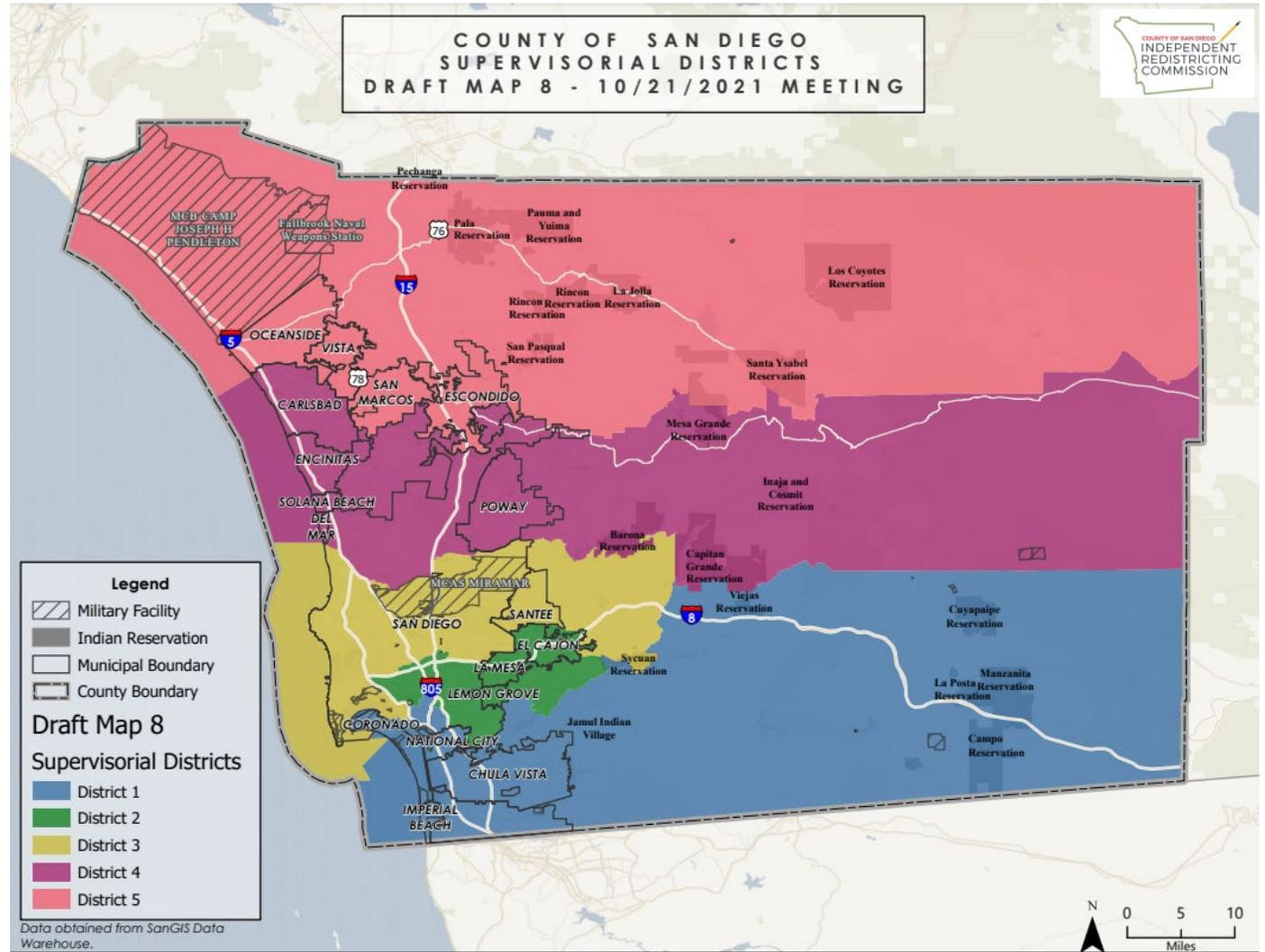
# Draft Map 6



# Draft Map 7



# Draft Map 8



IRC Mapping Directives Based on Public  
Comment From Draft Map Public Hearing on  
Nov 1

## 6.1. ACTION:

ON MOTION of Commissioner Kruglyak, seconded by Commissioner Chen, the Commission approved the following direction to FLO Analytics regarding Draft Map 7:

- Linking Oceanside, Vista, Carlsbad, San Marcos, all of Camp Pendleton, and all of Rancho Santa Fe.
- Escondido and areas north, and East County are a separate district.
- Coastal Districts expanded to include the regions that were highlighted by the Asian Pacific Islander Community in the discussion.
- District 1 expanded to include Barrio Logan and pushed south and potentially pushed a little bit north to allow for the size.
- And what is currently the PANA map focusing on keeping the BIPOC region at maybe the expense of Mission Hills, North Park, South Park, Kensington.

## 6.2. ACTION:

ON MOTION of Commissioner Surban, seconded by Commissioner Inman, the Commission approved the following direction to FLO Analytics regarding Draft Map 6:

- From District 4 to District 2: Mira Mesa, Sorrento Valley, Peñsaquitos (south of Lake Hodges, west of I-15, north of MCAS Miramar).
- From District 2 to District 4: Tierrasanta, Navajo, Lake Murray, Allied Gardens (south of SR-52, east of I-15, north of I-8).
- From District 1 to District 4: Alpine, Pine Valley.
- From District 2 to District 1: Logan Heights, Sherman Heights, Barrio Logan.
- Generally - preserve COI polygons (identified through public input) and jurisdictional geographies such as municipalities, community planning groups, school districts (ex: Mountain Empire School District). Use Interstate 8 and other highways/major arterials as corridors rather than boundaries to the extent necessary to do so.
- Tertiary consideration - AAPI COI in District 2 and Latino COI in District 1/ District 5/District 3 (in that order).

### 6.3. ACTION:

ON MOTION of Co-Vice Chair Garcia, seconded by Commissioner Russ, the Commission approved the following direction to FLO Analytics regarding Draft Map 7:

- District drawn with Escondido, San Marcos, Vista, Oceanside, to the northern border, to the eastern border, respecting what the North County tribal reservations described to us, in that district.
- Move Carlsbad south into the Coastal district, defer to FLO to make the rest of those districts work with regards to population size.
- The ultimate goal is to have in the East County two rural, unincorporated districts, a sort-of North County and a South County, rural districts like we heard mostly from East County, from South County citizens residents who spoke tonight.
- Incorporate the comments about AAPI and Barrio Logan neighborhoods.

#### 6.4. ACTION:

ON MOTION of Commissioner Chen, seconded by Commissioner Surban, the Commission approved the following direction to FLO analytics regarding Draft Map 7:

- From District 4 to District 2: Mira Mesa, Sorrento Valley, Peñsaquitos (south of Lake Hodges, west of I-15, north of MCAS Miramar).
- From District 2 to District 4: Tierrasanta, Navajo, Lake Murray, Allied Gardens (south of SR-52, east of I-15, north of I-8).
- From District 1 to District 4: Alpine, Pine Valley.
- From District 2 to District 1: Logan Heights, Sherman Heights, Barrio Logan.
- Generally - preserve COI polygons (identified through public input) and jurisdictional geographies such as municipalities, community planning groups, school districts (ex: Mountain Empire School District). Use Interstate 8 and other highways/major arterials as corridors rather than boundaries to the extent necessary to do so.
- Tertiary consideration - AAPI COI in District 2 and Latino COI in District 1/ District 5/District 3 (in that order).

# HOW DO I PARTICIPATE?

ATTEND AN UPCOMING INDEPENDENT REDISTRICTING COMMISSION MEETING!

- County residents are invited to provide input by joining the IRC Meetings online or in-person (virtual participation will be available for all meetings)
- For meeting locations and Zoom details, visit [www.drawyourcommunity.com](http://www.drawyourcommunity.com)



# How to Provide Feedback on Draft Maps

## KEEP IT SIMPLE

- ▶ Send an email to **[redistricting@sdcounty.ca.gov](mailto:redistricting@sdcounty.ca.gov)**
- ▶ Call us at **619-409-3003**
- ▶ Submit an e-comment at **[www.drawyourcommunity.com](http://www.drawyourcommunity.com)**
- ▶ Mail a letter to: **County of San Diego IRC  
1600 Pacific Highway, Room 402  
San Diego, CA 92101**

## FEELING INSPIRED?

- ▶ Draw your community of interest using the Community Builder Tool at **[www.drawyourcommunity.com](http://www.drawyourcommunity.com)**  
*(Provide as much detail as you can about your community and the characteristics or issues that bind you together and why you should be united in a single district)*
- ▶ Draw your map using the District Scenario Modeler at **[www.drawyourcommunity.com](http://www.drawyourcommunity.com)**
- ▶ Download a map, draw lines directly on the map and email to **[redistricting@sdcounty.ca.gov](mailto:redistricting@sdcounty.ca.gov)**

# UPCOMING IRC MEETINGS AND DRAFT MAP PUBLIC HEARINGS

Date	Time	Meeting & Location	Content
Monday, November 1	5:00 pm	<b><u>Draft Map Public Hearing &amp; IRC Rescheduled Regular Meeting</u></b> City of Chula Vista City Hall (Council Chambers) 276 Fourth Ave., Bldg. A, Chula Vista, CA 91910	<b>First revised set of draft maps presented</b>
Saturday, November 13	11:00am	<u>IRC Regular Meeting</u> Virtual	Second revised set of draft maps presented
Thursday, December 2	5:00 pm	<b><u>Draft Map Public Hearing &amp; IRC Special Meeting</u></b> San Diego County Office of Education 6401 Linda Vista Rd, Room 401-402, San Diego CA 92111	<b>Third revised set of draft maps presented</b>
Thursday, December 9	5:30 pm	<u>IRC Regular Meeting</u> County Administration Center 1600 Pacific Highway, Room 302, San Diego, CA 92101	Final draft map presented; IRC adopts Final Map.
Tuesday, December 14	2:00 pm	<u>IRC Special Meeting</u> County Operations Center 5520 Overland Ave, Training Room 120, San Diego, CA 92123	IRC approval of Final Report



# Ways to Participate and Stay in Touch!

**WEBSITE:** [drawyourcommunity.com](https://drawyourcommunity.com)

**EMAIL:** [redistricting@sdcounty.ca.gov](mailto:redistricting@sdcounty.ca.gov)

**PHONE:** 619-409-3003

**ADDRESS:** County of San Diego IRC  
1600 Pacific Highway, Room 402  
San Diego, CA 92101

**COMMUNITY BUILDER:**  
[drawyourcommunity.com](https://drawyourcommunity.com)

